Chlor-Alkali Site Reuse Planning Process Meeting # 3 April 29, 2008 5:30 – 8:00 PM Androscoggin Valley Hospital 59 Page Hill Road Berlin, NH

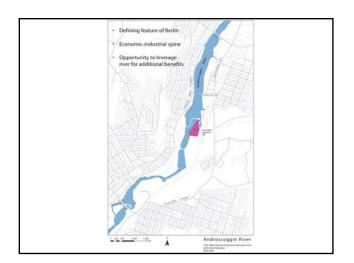
Purpose Evaluation of reuse ideas for Chlor-Alkali site Identification of preferred future uses for the site Diagramming and mapping Committee's preferred future uses and reuse considerations

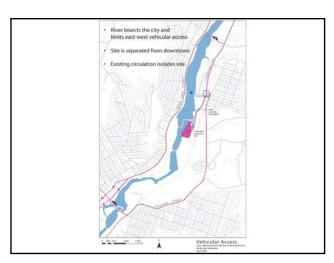
Meeting Agenda Meeting Overview Review Committee Work To Date (5:30-5:35 PM) Presentation of Land Use Analysis (5:35-5:50 PM) Suitability Matrix Evaluation (Small Groups) (5:50 – 6:30 PM) Pizza Break (6:30-6:45 PM) Mapping Workshop (Small Groups) (6:45 - 7:45 PM) Workshop Report Out & Next Steps (7:45 - 8:00 PM)

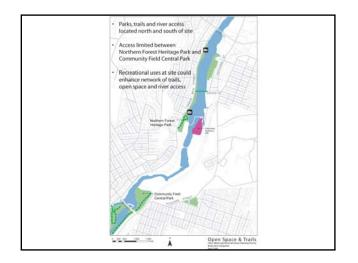
Uses Generated at January Committee Meeting Industrial (biomass cogeneration, transmission substation) Commercial (shops, restaurants) Office (office park, retreat center, hotel) Residential (senior housing, condos) Community Facilities (indoor recreation center, hockey rink) Recreation / Open Space (sports fields, festival space) Heritage Corridor (museum, heritage exhibits) Trails (heritage, wildlife viewing, walking & biking, demonstration forest) River Access (boating, picnic space)

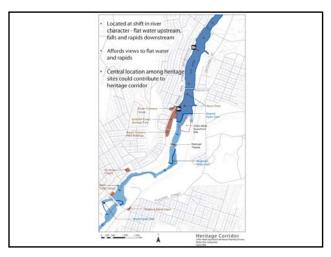
Community Goals (March 5th Mill Site Visioning Session) Increase pedestrian connections Enhance river access Increase green space Preserve / leverage mountain views Enhance heritage corridor Promote diversity of uses Enhance vehicular connections Create jobs Compliment downtown core

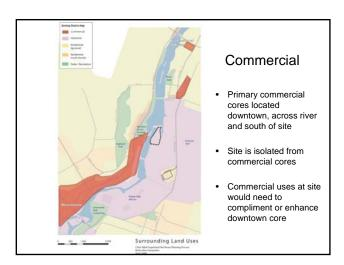


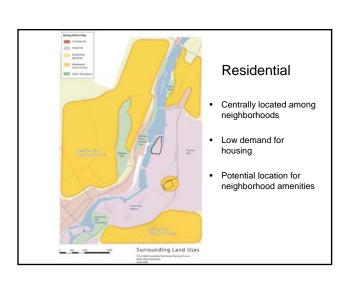


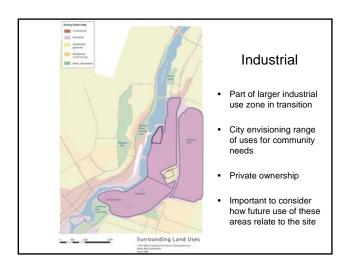


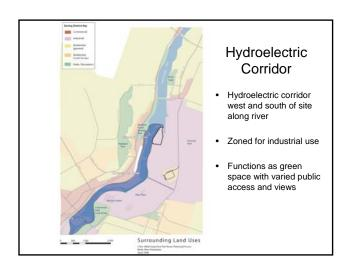













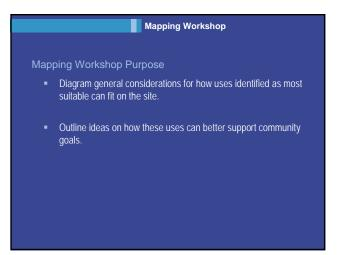
Suitability Evaluation Process Land Use Analysis River Vehicular Access Trails and Open Space Heritage Corridor Surrounding Land Uses Comments / Questions?

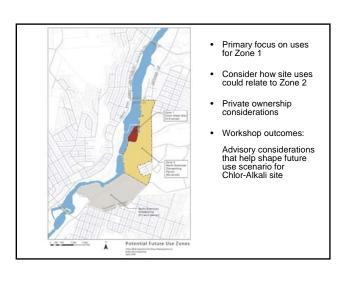
Meeting Agenda Meeting Overview Review Committee Work To Date (5:30-5:35 PM) Presentation of Land Use Analysis (5:35-5:50 PM) Suitability Matrix Evaluation (Small Groups) (5:50 – 6:30 PM) Pizza Break (6:30-6:45 PM) Mapping Workshop (Small Groups) (6:45 - 7:45 PM) Workshop Report Out & Next Steps (7:45 - 8:00 PM)

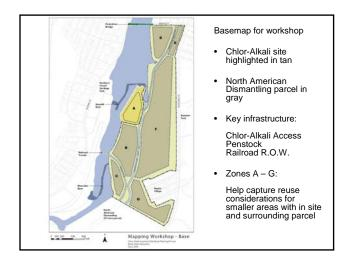
		Land Uses								
		Industrial	Commercial	Residential	Office	Community Facilities	Recreation Space	Heritage Corridor	Trails	River Access
		biomass cogeneration opportunities, transmission substation	netazanis. shops	condox, senior feasing	retreat center, office park	hookey riok, recreation center	sports fields, festival space	museum, exhibit space	hertage, wildlife, recreation	booling, pion space
	Increase pedestrian connections	1.6	М	N		*	. #	.#	*	.#
	Enhance river access	16		w		н	н	+	*	+
	Increase green space	¥	14	· W	w	w.	H	H	ж	:#
Goalis	Preserve mountain views	4	- 14	w	w	w	н	н	н	и
Community	Enhance heritage corridor	16		14	M	м	14	н	н	н
	Promote a diversity of uses		н	м	-	w	M	w		
	Enhance vehicular connections	W	м	W	н	Ĥ	Ä	ü	ü	М
	Create jobs	u		T.	M	M	10	м	, i	1
	Compliment downtown core	1/6	М	н	н	Ж	M	ж	ж	и


Suitability Evaluation Process Suitability Evaluation Discussion Which land uses stand out as least suitable? Which land uses stand out as most suitable? Which land uses appear to vary in their suitability? What would make these uses more suitable?












Mapping Workshop

Questions about mapping workshop?









Meeting Agenda

Meeting Overview

- Review Committee Work To Date (5:30-5:35 PM)
- Presentation of Land Use Analysis (5:35-5:50 PM)
- Suitability Matrix Evaluation (Small Groups) (5:50 – 6:30 PM)

Pizza Break (6:30-6:45 PM)

- Mapping Workshop (Small Groups) (6:45 - 7:45 PM)
- Workshop Report Out & Next Steps (7:45 - 8:00 PM)

Next Steps

Final Chlor-Alkali Reuse Planning Process Meeting

Draft Preferred Reuse Scenario

Using the finding of the land use evaluation exercise and mapping workshop, consultant team will develop a draft preferred reuse scenario for the Chlor-Alkali Site. This will be presented to the committee at the final meeting.

4th Chlor-Alkali Reuse Planning Committee Meeting

TBD June 2008